

# Release guide

LuciadLightspeed 2021.1

20 December 2021



# **Contents**

About this release	3
Benefits of the new features	4
Visualize CGRS and GARS military grids	4
Upgrade consideration	4
Enrich client applications with detailed background data	4
Sample code to get you started	5
Stream tiles faster and visualize them realistically with more 3D tiles processing capabilities	5
Create compact 3D tiles datasets by enabling Draco geometry compression	5
Create 3D tiles data sets that preserve material properties	6
Sample code to get you started	6
Other improvements	6
Upgrade considerations	6



## About this release

The 2021.1 release of LuciadLightspeed brings updated support for military grids, additional support for background data and improved tile processing capabilities.

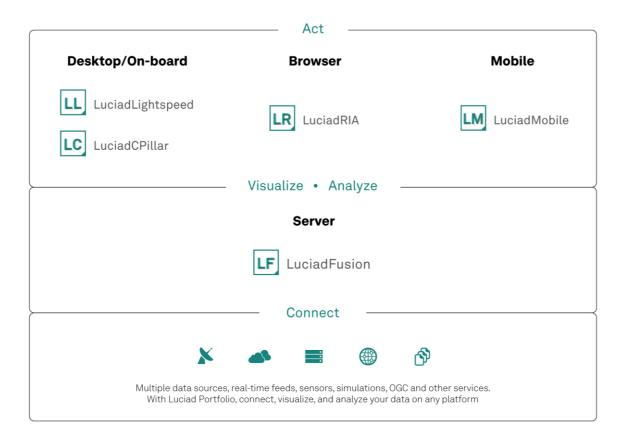


Figure 1:The Luciad Product Portfolio.



## Benefits of the new features

## Visualize CGRS and GARS military grids

Military grids complement global reference systems. In specific areas, coordinates can become quite precise and long. To avoid confusion, grid systems that specify areas with a combination of letters and numbers have been created. These grids can be global or area-specific for battlefield management purposes.

LuciadLightspeed already supported MGRS grids for both Lightspeed and GXY views and offered sample code for Common Grid Reference System (CGRS) and Global Area Reference System (GARS) grids.

With this release, LuciadLightspeed has been extended with API that supports both the CGRS and GARS formats and the visualization of CGRS and GARS grids on Lightspeed views. With the format API, you can convert lat/long coordinates into CGRS and GARS notation and use methods to parse grid coordinate strings into point objects.

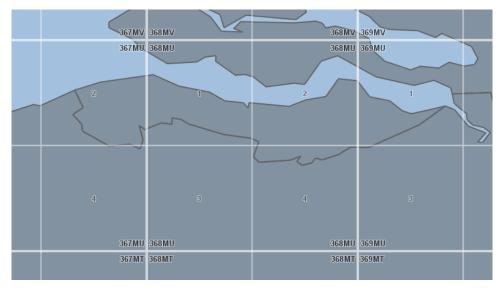


Figure 2: A GARS grid where each cell is split into 15-minute quadrants in the Lightspeed military grid sample.

#### Upgrade consideration

The military grid support for LuciadLightspeed has been moved to the "Defense Symbology" option. This means that you now need the Defense Symbology option for both the existing MGRS grid support and the new CGRS and GARS grid support. If you have any questions related to this change, please contact Luciad Product Management via product.management.luciad.gsp@hexagon.com.

## Enrich client applications with detailed background data

Operational data becomes more relevant when you show it in context. For that, you need detailed background data. There are various providers of such imagery data, and LuciadLightspeed already offers numerous data connectors that allow you to include background imagery. In addition, the OGC WMS and WMTS connectors ensure that you can also include any background data offered through those services.



With this release, we enriched our set of connectors with a connector for OpenStreetMap¹ data that is offered through OpenStreetMap tile servers. LuciadLightspeed can consume that data directly and display it in both the the GXY view and the Lightspeed view.

#### Sample code to get you started

A dedicated OpenStreetMap decoder has been added to LuciadLightspeed samples:

- samples.earth.decoder.osm.OpenStreetMapModelDecoder
- samples.earth.decoder.osm.OpenStreetMapLayerFactory
- samples.lightspeed.decoder.osm.OpenStreetMapLayerFactory.

More information can be found in the tutorials "Visualize OpenStreetMap raster tiles data on a GXY map" and "Visualize OpenStreetMap raster tiles data on a Lightspeed map."

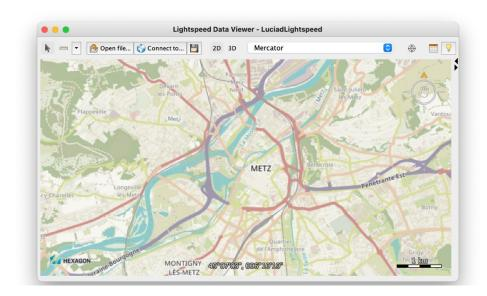


Figure 3: OpenStreetMap background data in the data viewer sample.

## Stream tiles faster and visualize them realistically with more 3D tiles processing capabilities

In this release, the 3D tiles processing engine has been extended with material support and tile geometry compression.

# Create compact 3D tiles datasets by enabling Draco geometry compression

3D tiles is an OGC community standard and popular exchange format for 3D information. A typical example of data that is very suitable to be exchanged in 3D tiles format is 3D city models. Despite the efficiency that comes from the tiled and multi-leveled nature of the data, there are still cases where the amount of data becomes a bottleneck. Data compression can solve that problem. Google's Draco is a popular library for compressing geometry during the encoding of a 3D payload into the gITF format.

<sup>1</sup> https://www.openstreetmap.org/



LuciadLightspeed's 3D tiles processing engine has now been extended with the capability to encode meshes as Draco-compressed 3D tiles. The benefit of applying this compression is that the resulting data set is significantly smaller, and the conversion time is only slightly longer.

#### Create 3D tiles data sets that preserve material properties

3D data sets have become more and more detailed and now often include texture information. Visualizing the textures of a data set helps users distinguish between objects and makes clear what each object represents. In the absence of textures, this is less clear.

There are situations where objects are quite similar in geometry. Factory and building data typically consists of geometrically similar objects, for example. Although those objects may look similar in form, we can still tell them apart through their material properties.

If 3D objects offer information on their material, such as metallic-ness and roughness, the LuciadLightspeed 3D tiles processing engine will now pick it up and encode it within the tiles. Any compatible client can then offer quite realistic rendering of the data. Note that LuciadRIA supports the rendering of 3D tiles, including material properties.

Because OBJ files typically do not encode a wide variety of materials, support for input data in binary GLTF has been added to the processing engine. The GLTF format can contain more material information.

#### Sample code to get you started

The Command Line Interface (CLI) Meshup sample now includes Draco compression and material support.

The Developer Guide "Processing meshes into OGC 3D tiles" has been extended with a "File formats and material properties" section with guidance on including material properties within the generated OGC 3D tiles data sets.

### Other improvements

- Line rounding is now supported for polylines and polygons. Lines and areas can be used to
  mark exact boundaries and areas. Sometimes, it is necessary to indicate an approximate
  area or boundary on a map. For that purpose, API has been added in LuciadLightspeed
  2021.1 to create rounded polylines and polygons and visualize and edit them.
- LuciadLightspeed now offers an easy way to set up scale ranges for all layer types, especially
  raster layers. The tutorial "Use scale to change layer visibility" has been created to get you
  started.
- LuciadLightspeed runs on Java 17 in compatibility mode.
- LuciadLightspeed's 3D tiles processing engine now uses optimized caching, resulting in faster processing.

## Upgrade considerations

The Lucy add-on *TLcyLspFallbackFormatAddOn*, which makes a Lucy application with a Lightspeed view fall back on an integrated GXY layer, has been deprecated and has been removed from the default add-on lists.



## **About Hexagon**

Hexagon is a global leader in digital reality solutions, combining sensor, software and autonomous technologies. We are putting data to work to boost efficiency, productivity, quality and safety across industrial, manufacturing, infrastructure, public sector, and mobility applications.

Our technologies are shaping production and people-related ecosystems to become increasingly connected and autonomous — ensuring a scalable, sustainable future.

Hexagon's Safety, Infrastructure & Geospatial division improves the performance, efficiency and resilience of vital services. Its Safety & Infrastructure solutions enable smart and safe cities. Its Geospatial software leverages the power of location intelligence.

Hexagon (Nasdaq Stockholm: HEXA B) has approximately 21,000 employees in 50 countries and net sales of approximately 3.8bn EUR. Learn more at hexagon.com and follow us @HexagonAB.

#### Copyright

© 2021 Hexagon AB and/or its subsidiaries and affiliates. All rights reserved

Warning: The product made the subject of this documentation, including the computer program, icons, graphical symbols, file formats, audio-visual displays and documentation (including this documentation) (collectively, the "Subject Product") may be used only as permitted under the applicable software license agreement, and subject to all limitations and terms applicable to use of the Subject Product therein. The Subject Product contains confidential and proprietary information of Intergraph Corporation, a member of the Hexagon Group of companies ("Hexagon"), its affiliates, and/or third parties. As such, the Subject Product is protected by patent, trademark, copyright and/or trade secret law and may not be transferred, assigned, provided, or otherwise made available to any third party in violation of applicable terms and conditions cited further below.

#### Terms of Use

By installing, copying, downloading, accessing, viewing, or otherwise using the Subject Product, you agree to be bound by the terms of the EULA found here:

https://www.hexagonsafetyinfrastructure.com/-/media/Legal/Hexagon/SI/Licenses/EULA\_SA\_SIG-Eng\_062021.pdf.

#### **Disclaimers**

Hexagon and its suppliers believe the information in this publication is accurate as of its publication date. Hexagon is not responsible for any error that may appear in this document. The information and the software discussed in this document are subject to change without notice.

Language Translation Disclaimer: The official version of the Documentation is in English. Any translation of this document into a language other than English is not an official version and has been provided for convenience only. Some portions of a translation may have been created using machine translation. Any translation is provided "as is." Any discrepancies or differences occurring in a translation versus the official English version are not binding and have no legal effect for compliance or enforcement purposes. Hexagon disclaims any and all warranties, whether express or implied, as to the accuracy of any translation.

Reasonable efforts have been made to provide an accurate translation; however, no translation, whether automated or provided by human translators is perfect. If any questions arise related to the accuracy of the information contained in a translated version of Documentation, please refer to its official English version. Additionally, some text, graphics, PDF documents, and/or other accompanying material may not have been translated.



#### Links To Third Party Websites

This Document may provide links to third party websites for your convenience and information. Third party websites will be governed by their own terms and conditions. Hexagon does not endorse companies or products to which it links.

Third party websites are owned and operated by independent parties over which Hexagon has no control. Hexagon shall not have any liability resulting from your use of the third party website. Any link you make to or from the third party website will be at your own risk and any information you share with the third party website will be subject to the terms of the third party website, including those relating to confidentiality, data privacy, and security.

Hexagon provides access to Hexagon international data and, therefore, may contain references or cross references to Hexagon products, programs and services that are not announced in your country. These references do not imply that Hexagon intends to announce such products, programs or services in your country.

#### Revisions

Hexagon reserves the right to revise these Terms at any time. You are responsible for regularly reviewing these Terms. Your continued use of this Document after the effective date of such changes constitutes your acceptance of and agreement to such changes.

#### Questions

Contact us with any questions regarding these Terms.